# 2024 Laclede County DOULTE guide & map

CABIN OF





# HORSEPOWERED HEARTBEAT



MUSEUM

Remember when driving was a joy? Back when you drove to escape, to feel that rush of freedom, or to connect with the person across that bucket seat from you. You'd share a smile when that one song came on; the stereo would get turned up, and windows would get rolled down. You can recapture that moment—or find it for the first time—on Route 66. Feel that horsepowered heartbeat that you've been missing in America's Heartland.

Take the Scenic Route: VisitLebanonMo.org

Take a little drive

> As you make your trip along Route 66, be sure to stop by these fine businesses that helped make this guide possible.

# Thank you for your support!

Tourism DepartmentInside Front Cover
Mudslingers Inside Back Cover
Laclede County LibraryBack Cover
Welcome to the Heart of Route 66!2
Swiss Inn
Munger Moss Motel 4
3 Named to Laclede County Route 66 Wall of Fame5
Westgate Trailers & Equip5
Shepherd Hills Factory Outlets
Lebanon Route 66 Festival7
A Taste of Andy's7
Boat Town Brewing8
CCYDNE Hobbies8
Laclede Electric Cooperative9
Page Printing9
Detour Downtown10 & 11
RE/MAX Next Generation12
Mid Missouri Stockyards13
Public Enemy: Bonnie & Clyde

Ümrschlkr Burger Company15
Falcon Floor Covering15
Taco John's10
Keen Motors 17
Jonesy's Travel Center18
United Country Real Estate VIP Realty 19
Hazelgreen to Sleeper MAP20
Sleeper to Wrink's MAP22
Wrink's to Highway 5 MAP24
Highway 5 to West Lebanon MAP20
E-Z Pawn27
West Lebanon to Caffeyville MAP
C&C Farm & Home
Caffeyville to Phillipsburg MAP
C&J's Classic & Muscle Cars
Phillipsburg to Webster Co. Line MAP 32
State Farm - Carey Heitman
Mike-E-Auto
Nature's Best Pet Shop
Paterno Realty

Lance Cromer, Inc
McDonald's
Heartland Antique Mall
Laclede County Record
Owen Sandblasting LLC
Mid-Missouri Bank
The Manor House Inn39
S&S Recycling
Tinted Visions41
Elm Street Eatery41
Fantasy Threads
National TV Sales & Rental
Orchard Hills Package Store
Crow Paint & Glass, Inc
Cackle Hatchery44
Nature's Pantry45
El Sombrero45
T's Redneck Steakhouse & Distillery 40
Starnes Auto LLC
Henderson Heating & Cooling

ROUTE

2024 LACLEDE COUNTY ROUTE 66 GUIDE & MAP



# Welcome to the Heart of Route 66!

Thanks for picking up a copy of the 2024 Laclede County Route 66 Guide and Map, a joint project of the Lebanon-Laclede County Route 66 Society and the Laclede County Record. With this seventh edition of our guide, you can travel 36 miles of Route 66 from one end of Laclede County to the other, identifying mile-by-mile nearly 100 existing and past points of interest that made the Mother Road the attraction it continues to be today.



You also can explore the shopping, dining, lodging, antiquing, factory outlets and many other attractions offered by the nearly 50 advertisers whose support made it possible for this guide to be free. Please consider spending a full day or more in Lebanon, "The Heart of Route 66," and Laclede County to experience everything we have to offer.

## If your time is short, make sure you see what we consider Laclede County's nine biggest Route 66 attractions. From east to west:



#### Gasconade River Bridge

The historic Gasconade River Bridge is about two miles west of the Pulaski-Laclede county line. Built from 1922 to 1924, closed in 2014, the bridge

was threatened with demolition, but in 2023 the Route 66 Association of Missouri assumed ownership from the state of Missouri with a goal of rehabilitating it for pedestrian and bicycle use. To access it, look for turnoffs to the south on either side of the replacement bridge, which opened in 2019. The bridge's four spans include two Parker Trusses, one Pratt truss and a Warren Pony Truss.



#### **Munger Moss Motel**

When you think of Route 66 in Lebanon, Missouri, the first image that comes to mind probably is the beautiful neon sign of the Munger Moss Motel, which celebrates its 78th anniversary in 2024. You've seen that sign featured in many Route 66

books and magazines. Pete and Jesse Hudson purchased the Munger Moss sandwich shop in 1945 and moved it from the old, bypassed alignment of Route 66 at Devils Elbow to Lebanon. The motel opened the following year. Bob and Ramona Lehman bought the motel in 1971. Bob died in 2019, Ramona in 2023. The Lehmans were inducted into the Laclede County Route 66 Wall of Fame in 2022.



PAGE

#### Wrink's Market

Wrink's Market on the north side of Route 66, just past the Munger Moss Motel, was operated by the late Glenn Wrinkle, a true Route 66 ambassador, from 1950 until his death in 2005. It was reopened under the name The Vintage Cowgirl at Wrink's Market by his granddaughter, Katie Wrinkle, in 2017. Today, The Vintage Cowgirl is an awardwinning restaurant bringing you the nostalgia of Wrink's Market on Route 66. Glenn Wrinkle was inducted into the Laclede County Route 66 Wall of Fame in 2022.



#### **The Manor House Inn**

The stately mansion across from the Cowan Civic Center reopened to the public in 2018 as The Manor House Inn, a bed-and-breakfast targeting Route 66 travelers. The ambitious restoration project by new owners Randy and Bronwen Palilla and Jason

and Michelle Cochran returned the home to its earlier role on The Mother Road. From 1932 to the early 1970s, the building provided overnight accommodations to Route 66 travelers under the names Lenz Tourist Home, Lenz Homotel — an amalgamation of "home" and "motel" — and, in its later years, simply the Lenz Motel, operated by William and Ethel Lenz. The Lenzes were inducted into the Laclede County Route 66 Wall of Fame in 2023.



#### Lebanon-Laclede County Route 66 Museum

Lebanon is proud to be the home of an internationally known Route 66 Museum located in the Lebanon-Laclede County Library.

66

The museum attracted visitors from 50 countries and 50 states last year. The 3,500-square-foot museum, which celebrates its 20th anniversary this year, honors the legacy of Route 66 in Laclede County and includes a Route 66-themed gift shop. It's open six days a week, and admission is free. Make sure you see the Laclede County Route 66 Wall of Fame honoring "those who made exceptional contributions to the development or promotion of Route 66 or who operated legendary businesses on Route 66 in Laclede County, Missouri."



#### Route 66 Murals at Boswell Park

The three murals at Route 66-themed Boswell Park are a tribute to the county's proud history on The Mother Road. In recent years the park has been redeveloped to include a Route 66-themed playground, a winding replica of Route

66 called "66 Mural Drive," a Blue Star Memorial Garden, replicas of arches that once welcomed Route 66 travelers to Lebanon with the greeting "Our Town, Your Town," a replica of the fountain that once was a marvel of the stone cottages at Nelson's Dream Village, and an amphitheater.

The first mural depicts a 1957 Chevrolet driving past the "Our Town, Your Town" sign at the entrance to Lebanon. It's designed so you can pull your classic car in front of it and pose for pictures. The second mural shows a 1927 Texaco gas truck crossing the Gasconade River Bridge. The third mural depicts the "Nelson Family Legacy," which recognizes the many contributions Col. Arthur T. Nelson and his descendants made to Route 66 in Lebanon, including donating 40 acres for the right-of-way and founding such iconic businesses as the Nelson Hotel and Nelson's Dream Village. The mural pays tribute to Nelson's Dream Village and the Nelson family's famous apple orchard.



#### Camp Joy cabin at Boswell Park

Before you leave Boswell Park, check out the Camp Joy cabin on the hill. Camp Joy was one of Lebanon's first Route 66 tourist camps, founded by the Spears family in 1927, one year after the gravel road through Lebanon was designated Route 66. Camp

Joy was located at the present location of Sing Rental, and owner Lee Sing donated the last surviving cabin to the Route 66 Society in 2019. Volunteers from the Route 66 Society restored the cabin inside and out and moved it to Boswell Park. The flower gardens planted by Laclede County Master Gardeners celebrate the flowers that lined Route 66 in its early days courtesy of Col. A.T. Nelson. Make

Every year we learn more about Laclede County's Route 66 history. Text for this 2024 guide was updated by Gary Sosniecki of the Lebanon-Laclede County Route 66 Society. Valuable resources were the weekly "A Look Back" and "Pics from the Past" features by Laclede County Record historian Kirk Pearce and the book, "Route 66: Laclede County Memories 1926-1957." Copies of the book may be bought at the Laclede County Record office and the Lebanon-Laclede County Library gift shop. We're also indebted to authors Joe Sonderman and the late C.H. "Skip" Curtis for their extensive Route 66 research.

The cover, designed by Daniel Foust of The Laclede County Record, showcases the 1955 Chevy Two-Door Post of Route 66 Society

sure you read Camp Joy's history on the cabin's north side. Outlaws Bonnie and Clyde were among Camp Joy's most notorious customers.



#### Underpass Café

About nine miles west of Lebanon on Route 66/Highway W, just west of the Frisco Railroad bridge, you'll find

the Underpass Café. The Route 66 Society finished restoring the building's exterior in 2019. O.E. Carter and Ed Lawson, who previously operated two gas stations in Lebanon, owned the café, a prefabricated gas station and a garage. The gas station, no longer standing, opened in 1941, and the café was added in 1950. The station was handy for those truckers who needed air after letting it out of their tires in order to pass under the bridge. The businesses closed sometime after the new Interstate 44 bypassed them in 1957.



#### **Twin Oaks**

About a mile west of Phillipsburg on Route 66/ Highway CC, you'll find the Twin Oaks service station and tourist camp, now being restored. The gas station, believed to have been built in 1925, was owned

by Sadie McMenus, widow of a Phillipsburg merchant. Other buildings include the restaurant, a water tower that delivered water to the cabins, and one cabin. A mechanic's garage in back, built in 1962, has been remodeled into apartments. The business was named after the many double-trunked oak trees on the property at the time. Gala annual picnics were held at a roadside park across the road every July through 1938.

#### **Before you start**

We remind you that some of the Route 66 landmarks are on private property. Please don't trespass where it's obvious you shouldn't.

supporter Alva Starnes, owner of Starnes Auto Body and Glass.

The guide is only as accurate as the memories of those who contributed to it. If you find an error or know of a landmark we missed, please let us know for the next update. Remember that odometers may be calibrated differently, so locations of landmarks may differ slightly in your vehicle.

Advertising for this publication was sold by Jennifer Early, publisher of the Laclede County Record. Design was by Daniel Foust, Laclede County Record. Distribution to Route 66 locations statewide was by Gary and Helen Sosniecki of the Route 66 Society. We thank all the businesses and organizations that participated.







Route 66 Bridge over Gasconade River in the Scenic Missouri Ozarks.

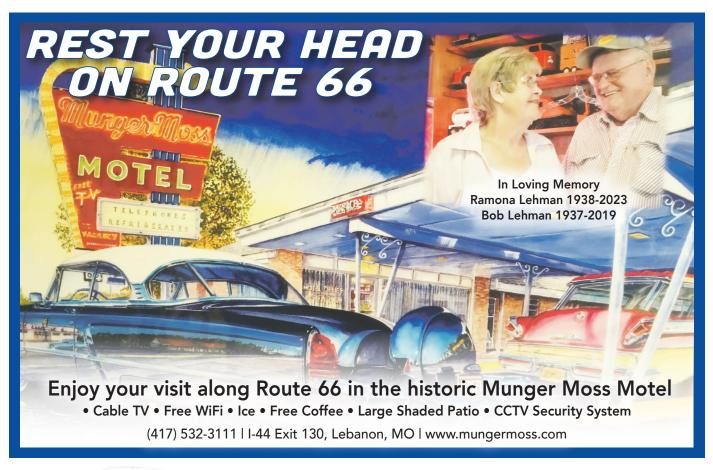


Highway 5-32 bridge over New Route 66/ (Interstate 44.

# <image>

Swiss Inn

🗽 356 N. Jefferson Ave, Lebanon, MO • 417-532-7625









# 3 Named to Laclede County Route 66 Wall of Fame

An entrepreneur whose business grew from selling ice water to having a Route 66 town named after him, a family that owned three gas stations and a popular Conway restaurant famous for its "little round pies," and a woman who owned six motels including Lebanon's El Rancho and Holiday motels are the newest members of the Laclede County Route 66 Wall of Fame.

#### The Wall of Fame is located at the entrance to the Route 66 Museum at the Lebanon-Laclede County Library, 915 S. Jefferson. The museum and library are open from 8 a.m. to 8 p.m. Monday through Thursday, 8 a.m. to 5 p.m. Friday and 10 a.m. to 4 p.m. Saturday. Closed Sunday. Admission is free.

#### The 2024 Wall of Fame inductees are, in alphabetical order:

#### J. FLOYD CAFFEY

J. Floyd Caffey was an entrepreneur who sold ice water, then Coca-Cola, to travelers on the Old Wire Road even before Route 66 existed. Seeing a business opportunity in supplying the needs of motorists, J. Floyd moved to the new route, built a grocery to supply men building the highway, then a café and filling station. In 1925 the community became known as Caffeyville. J. Floyd later added another gas station, a feed mill for grinding corn and wheat, a campground, cabins for overnight guests, a garage, and several rental houses. Caffeyville survived the widening of Route 66 after World War II but not the construction of Interstate 44 in the 1950s when the state bought and razed the entire town.

• S.W. "SIM" HARRIS & BARNEY AND MARIE HARRIS

TRAILERS & EQUIP.

The Harris family of Conway — father S.W. "Sim," son Barney and Barney's wife Marie — were Route 66 mainstavs for 35 years, beginning in 1930 when Sim built the first of three gas stations and a tourist court on opposite corners of Route 66. Barney and Marie built the first Harris Cafe — better known as "Barney's" — next to Sim's Standard station on the northeast corner. Barney's became legendary as the "Home of the Little Round Pie." The restaurant was open 24 hours in its early days, serving busloads of soldiers during World War II. The Harrises moved their cafe twice (1952 and 1958) as the highway moved, closing for good in 1965 when the Conway I-44 interchange was built.

#### MARIE WILLIAMS

Marie Williams owned six motels at various times, including two on Route 66 at Lebanon. In 1957, Marie and husband Forrest "Tiny" Luper bought the Vesta Court, changing the name to the El Rancho, and began to

Mon.-Fri. 8am-5pm · Sat. 8am-12pm

www.westgatetrailer.net



remodel. Five weeks later, Tiny Luper died. Marie and a customer, Bill G. Williams, were married the next year. They sold the El Rancho, bought a motel in northern Missouri, but returned to Lebanon in 1964 to buy the Travel Town Motel, which they operated as The Holiday Motel, a Friendship Inn, until 1990. Marie served on the Missouri Tourism Commission for six years and, in 1969, was recognized with a Citation of Honor by the U.S. Motel Association of America.

This year's honorees join:

2022 inductees:

-Bob and Ramona Lehman, longtime owners of the Munger Moss Motel.

---Col. Arthur T. and Lizzie Nelson and Frank and Dorothy Nelson, operators of "Nelsonville" businesses at Route 66 and Highway 5.

---Charles and Lida Spears and Emis and Lois Spears, founders of Camp Joy.

—Bill Wheeler, organizer of the first Lebanon Route 66 Festival and the Lebanon-Laclede County Route 66 Society.

—Glenn Wrinkle, operator of Wrink's Food Market for 55 years.

#### 2023 Inductees:

—The Direct Route Delegates – 1922: I.T. Curry, W.M. Hawkins, Bert Henderson, Andrew Rader, Fred D. Harris, Phil M. Donnelly, L.C. Mayfield and the Lebanon School Band, the community leaders who in 1922 successfully campaigned for the future Route 66 to be routed through Lebanon.

—William and Ethel Lenz, a husband and wife who welcomed guests into their Lebanon tourist home for 40 years.

—The Bacon-Speaker Family: Tom Bacon, Thornton 'Thorny' Speaker, Tommy Speaker, Teddy Speaker, Lena Bell Speaker England and Dale Speaker, a three-generation family that operated a Lebanon gas station for seven decades.

#### HISSOUR HISSOUR CONTE 666





Historic Route 66 stretches across the U.S. from Chicago to Los Angeles. Along the way, in Lebanon, MO is a growing popular landmark stop for any history enthusiast, tourist, or local Ozark resident. Shepherd Hills Factory Outlets started in the outlet business in 1972 as an outlet for locally made Walnut Bowls.

Ida & Rea Reid, founders, began their entrepreneurship operating a motel in the 1960's called the Capri Motel which was located right along Route 66, known today as I-44. They sold the Capri Motel in 1966. Ida & Rea along with their sons, Rod & Randy, started a new business in 1972 called Shepherd Hills Gift Shop, which was leased as part of the Shepherd Hills Motel and happened to be located in virtually the same spot as the Capri Motel.

Later, as they began expanding, they bought the motel as well as the gift shop and began construction of their current building in 1999. In the meantime, Shepherd Hills added additional locations including those in Osage Beach, MO, Branson, MO, and Eddyville, KY, and brought in other quality products to the lineup including Wüsthof, Precious Moments, Benchmade, and of course, Case XX pocket knives -- making the latter also available through catalog mail order and eventually on the web at: **www.ShepHills.com**.

1900 W. Elm St., Lebanon MO 65536 417-532-7000 OPEN 7 DAYS A WEEK 8AM - 8PM

## Lebanon Route 66 Festival

#### Route 66 Society

Exciting changes are coming to this year's Lebanon Route 66 Festival, including a free, evening concert by Branson's Famous Baldknobbers, a shift in activities to later in the day, and, for the first time in years, judging of the car show.

One thing that won't change: Lake Regional Health System returns for the second year as the festival's presenting sponsor. "The reason we're back this year is because of the people," CEO Kevin McRoberts said at this year's Lebanon-Laclede County Route 66 Society annual membership meeting.

The 2024 Lebanon Route 66 Festival will be Saturday, June 1, at Route 66-themed Boswell Park. The new starting time will be noon, later than in recent years, so the weather will be cooler for the climactic event, the Baldknobbers' concert, in the Boswell Park Amphitheater. Those attending should bring lawn chairs.

The Baldknobbers are a country-music and comedy variety show featuring Brandon and Megan Mabe and also featuring Buffalo and Lebanon-area native Ashley Dawn Prater and Branson's 2023 Male Vocalist of the Year, Shane VanCamp. The Mabe family began the Branson familyentertainment phenomenon in 1959. "We think it will be a big draw for the

festival," Route 66 Society Vice President Mike Boggs said about the concert.

The opening event, as usual, will be the car parade down Route 66 — again sponsored by Graven, Chrysler,

Dodge, Jeep, Ram ending at Boswell Park for a cruise-in. This year, cars will be judged, with classes and prizes to be announced. Festival

planners are hoping that the judging will attract more car clubs. Lineup will be ay 11 a.m. on Wyota Drive in the Lebanon Industrial Park, east of the Munger Moss on Route 66.

More activities at the park will be under way by noon, including food trucks, bounce houses, vendors, sponsor tables and merchandise tables. Registration information is available at LebanonRoute66.com or in person at the



Full Service Catering Restaurant is available for groups up to 175 people, even on weekends Bar Service Available Upon Request

Restaurant Open Monday thru Thursday 7:30am to 2pm



1225 Millcreek Rd, Lebanon, MO 65536 (417) 533-5353 f www.andys417.com



DJ Lil'Wil, who played music for the Route 66 Society's successful Trunkor-Treat last October, will play music all afternoon of the festival.

The Route 66 Disc Golf Putting Challenge will return for a second year. The tournament is sponsored by Slim Chickens, facilitated by Disc Golf Monkey and supported by Prodigy Discs. Adults will compete for cash and prizes. Kids will play free, with prizes. Custom discs will display the festival logo. Proceeds will benefit a local charity still to be named.

A dunk tank featuring local celebrities again will benefit the Lebanon Police Department's "Shop with a Cop" program.

More festival attractions will be added over the next few months. "We're still working on more cool stuff," Boggs said.


"I think the changes we're making are necessary to keep our festival competitive with other events, and bringing in the Baldknobbers will take us to a new level," Boggs said. "This could be our best festival yet."

The 2024 festival will be Lebanon's 17th since the first festival was held in 2001 to celebrate the 75th anniversary of Route 66. Festivals were held annually through 2009 and resumed in 2017 after a seven-year gap.

"I'm sure we'll have a big turnout," Owen said. "Just pray for good weather."

PAGE









Nelson's Dream Village at the northwest corner of Route 66 and Highway 5 was a vision conceived in a dream by Col. A.T. Nelson. The village of 12 Old Englishstyle cabins opened in 1935.



Parsons Lodge on Highway 66, Hazelgreen, MO.

# Proud to be your printer since 1945





4 Acre Camp, also known as 4 Acre Court, was located four miles east of Lebanon on Route 66. According to the 2002 book "Route 66: Laclede County Memories, 1926-1957," the camp was built in 1939 by Ray Coleman and Blackie Walters. It included "family units and a campground, along with the station/residents in front."





HISSOURI ROUTE



Just a short drive off of Route 66, Downtown Lebanon has a lot to offer including restaurants, shopping, beauty, and specialty shops. You'll be glad you visited!



Just a short drive off of Route 66, Downtown Lebanon has a lot to offer including restaurants, shopping, beauty, and specialty shops. You'll be glad you visited!

## HOME TO HARDWORKING AGENTS





#### **COME SEE US AT OUR NEW LOCATION ON ROUTE 66**



# 440 W. ELM STREET, LEBANON, MO



The Midway Motel and Standard Station on Route 66 at Phillipsburg, pictured in the late 1950s after the opening of New Route 66 and Interstate 44. The back of the postcard advertises these features: "Tiled Bath — Air Conditioned — Panel Ray Heat — Cafe — Gifts — Standard Gas — Reasonable Rates — Quiet — off The Highway." Originally, this was the site of Midway Cafe and Camp. The Standard Station, later remodeled for other business uses, was destroyed by a fire several years ago. The motel, converted to storage units, was torn down in 2017.



The Rock Court, which included a barbecue restaurant, was located on the south side of Route 66 just west of the Munger Moss.



# Public Enemy: Bonnie & Clyde

#### **Route 66 Society**

They were called "public enemies" — gangsters whose crimes were so notorious, so well-publicized across the nation that they became celebrities. And sometimes public enemies like Bonnie and Clyde and Pretty Boy Floyd were seen traveling Route 66 through Laclede County.

For example, all three spent several memorable days at Camp Joy in Lebanon. Siblings Joy Spears Fishel and Clark Spears, whose parents and grandparents owned the popular Route 66 cabins, wrote about the visit for the Winter 1995 issue of Show Me Route 66 Magazine:

"They had been staying at the court for two or three days. We had no idea who they really were, but we had noticed that their behavior was a bit strange. They never moved their car out of the 'drive-in' garage. Only one at a time would come out, go for food, and go back inside their unit. Working on a tip, the county sheriff and his men came to investigate. A shootout at Camp Joy was just narrowly averted, for Bonnie Parker and Clyde Barrow and Pretty Boy Floyd had left only an hour before!"

A bullet-riddled sign reading "BONNIE & CLYDE SLEPT HERE" rests atop the bed in the restored Camp Joy cabin at Route 66-themed Boswell Park. The sign is symbolic. Nobody knows if they stayed in that actual cabin.

Bonnie and Clyde also slept at the Midway Camp on Route 66 just outside Phillipsburg. Ruthlene Shank Calton, whose parents operated the tourist court for several years, told the story in the same Winter 1995 issue of Show Me Route 66 Magazine:

"One time we had three guests come in that appeared to be just ordinary people, but later we found out that they were Bonnie Parker, Clyde Barrow, and Clyde's brother. They rented a cabin for the night, parking their



#### Bonnie & Clyde

car in the enclosed garage. Clyde signed the register, but I don't remember what name he used, although it was an alias. The small one-room cabin seemed to please them. They were all well-mannered, and seemed to be very appreciative. Later, they came down to eat 'supper' and were very complimentary of my mother's cooking. The next morning the men came down for breakfast, but carried Bonnie's food back to the cabin. Later, my father, who 'never saw a stranger' teased Bonnie saying, 'That's the way with these lazy women, the men have to serve them breakfast in bed.' She laughed, and replied, 'But we're worth it!' As they left, father noticed something strange: Bonnie lit up a cigar and began smoking it! They had been gone less than an hour when a state trooper came by looking for them. Not long after that, they

were killed in a shootout." Bonnie and Clyde were considered the most-notorious customers of the Harris Café, "The Home of The Little Round Pie," on Route 66 in Conway. In a 1965 interview for the Springfield Daily News, restaurant owner Barney Harris said the couple ate there four or five times, always at a certain table where they could watch the windows. Harris recalled that they paid in silver.

Thirty minutes after Clyde Barrow and Bonnie Parker left for the last time the highway patrol swarmed in, and Barney and Marie Harris learned who their customers really were.

Some sources say Bonnie and Clyde once napped at Bacon Station, later Speaker's Mobile, in Lebanon.

The sheriff advised people to "leave them alone, and they will move on..."

In a 2018 interview, Tommy Speaker remembered the day a big four-door car pulled around to the back of Bacon Station, owned by his grandfather. Three or four people, one of them a

woman, got out. They placed violin cases on a picnic table and laid down on the grass to rest. Tommy's grandfather, Tom Bacon, suspected that the violin cases carried Tommy guns, and that the visitors were Pretty Boy Floyd and his gang.

"My grandfather said, 'Tommy, you go to the house right now. Don't run, and don't look back."

Speaker, then a youngster, looked back anyway and saw the car's passengers in the back yard while his grandfather reached for the phone.

"I don't know the details, but I know he called (Sheriff) Sam Allen and told him Pretty Boy Floyd was here," Speaker recalls. "Sam told him just to leave them alone. 'We're not coming.""










Charley Gilmore built this station west of the Gasconade River Bridge at the same time I-44 was built, because for a few years this segment of Route 66 still was being used as I-44's westbound lanes. Estill Clay, the first employee, remembered pumping the first tank of gas at the station. Al Harper was the subsequent operator, selling Skelly gas. The station still stands today on Hidden Hills Road.



Brochure promoting Eden Resort, just west of the Gasconade River Bridge.

Rock Ridge Station was located on what today is Hidden Hills Road.





The 66 Motel.


# BREAKFAST, LUNCH, and DINNER



1215 Millcreek Road • Lebanon, MO



ROUTI



Tommy Speaker in 1946 in front of the original Speaker's Station in Lebanon.



Caldwell Truck Stop on Old Route 66, looking east toward the Nelson Tavern, on Dec. 4, 1957, shortly after New 66 (today's I-44) had opened. Dave Caldwell bought the old Claxton Hotel in 1949. The business remained open until 1971. It's now the site of Ed Morse Ford.



# Where Route 66 meets Homestyle Cooking at its finest!





Woods DX Station was one block east of the junction of Route 66 and Highway 5. It remains standing.



The Bell Motel and Restaurant, where presidential candidate Barack Obama ate in 2008.

The Capri Motel was at today's location of Shepherd Hills Factory Outlets.



Brownie's was a popular roadhouse with cottages 12 miles east of Lebanon on Route 66.



#### **MARKETING AGRICULTURAL PROPERTIES ALONG THE HISTORIC ROUTE 66**





#### HAZELGREEN TO SLEEPER

To start the westbound tour, exit Interstate 44 at Missouri 133 (Exit 145) and go south to the outer road, which is Route 66. Turn right (west). Set your trip meter to zero at the Laclede County line. Buildings and landmarks from the Route 66 era that still can be seen are boldfaced in this guide.

Mile 0.0 (Eastbound Mile 36.0) — Pulaski-Laclede county line. Start of tour.

Mile 0.2 (Eastbound Mile 35.8) — Long thought (incorrectly) to have been a Route 66 motel, the long building on the south side was built by Neil and Mildred Hancock as six apartments rented mostly to military families. In the late 1960s, the property was acquired by Elva Lea Stewart Henson, who converted the eastern two apartments into a beer-and-pizza joint, the Wayside Inn. "It was mostly a joint for locals to hang out," Rich Green, Henson's cousin and the current owner, said. The bar featured live music, including an impromptu appearance by Waylon Jennings. It closed about 1998.

Mile 0.2 (Eastbound Mile 35.8) — Take a quick glance north across I-44 to see where Ed Lentz's one-time Oasis Truck Port and Café was located before being destroyed by fire in 2022. The truck stop — built in 1956 (garage) and 1958 (restaurant), then closed in 1976 — was accessible from Route 66 via the old, preoverpass alignment of Missouri 133. Between 1951 and 1993, Lentz operated gas stations in four different locations on Route 66 in Laclede and Pulaski counties. Three locations included restaurants. Two had motels. Three were called the Oasis Truck Port. Twice, he was forced to start over because the state moved a highway. This location was No. 2. The last location, on Missouri 133 north of I-44 at Hidden Hills Road, survives under different ownership.

# Mile 0.3 (Eastbound Mile 35.7) — The old Phillips 66 station on the south side, at various times operated by Kenneth Howlett and Roma Hoffman, shared a parking lot with a café that also was one of the first Walnut Bowls stores. Both businesses were impacted when Missouri 133 was moved to the new overpass in the early 1970s.

Mile 0.7 (Eastbound Mile 35.3) — "A Guide Book to Highway 66" by Jack D. Rittenhouse, the first complete Route 66 tour guide when published in 1946, described Hazelgreen like this: "This town is typical of many throughout the Ozarks, drawing their livelihood from the fishermen and vacationists who throng the region. As in nearby villages, native pottery and other handicraft items are sold here." Jack and Andrew Brazier built the first store at Hazelgreen in 1870. The field on the south side was the site of Walker's Resort, run by John and Lola Walker and Lee and Alva Walker. The resort was next to the Hazelgreen Store and Post Office and a Sinclair gas station. On the north side, where 1-44 is now, were another gas station and Parsons Lodge, advertised in the early 1930s as a "peaceful spot where you can rest, and every desire for fishing, boating, swimming, driving, riding or hunting can be enjoyed in the fullest measure." The grounds included a dining room with home-cooked meals, tennis court and croquet court, and the owners "personally stocked the waters adjacent to Parsons Lodge with thousands of bass." At the top of the hill across I-44 was the Cedar Bluff Resort, started by G.E. and Laura Wrinkle, the parents of Glenn Wrinkle, who operated Wrink's Market in Lebanon. Glenn described the resort as consisting of a farm house, one-room and four-room cottages, and tents. Meals and rooms at the residence were \$2 per day, \$12 a week, and \$45 a month. A younger generation will remember the Black Cat bar, liquor store and bait shop west of the cemetery on the south side of Route 66.

Mile 0.9 (Eastbound Mile 35.1) — Hazelgreen Methodist

Church on south side was rebuilt in 1957 after the construction of Interstate 44 forced the old church to be razed. The congregation held its last service on Easter 2023. The building was sold Nov. 15, 2023, to a Pulaski County resident who tentatively has renamed it Hazelgreen Reformed Chapel.

**Mile 2.2 (Eastbound Mile 33.8)** — Riverview Restaurant and a gas station were on the north side just before the old Gasconade River Bridge.

Mile 2.1 and 2.5 (Eastbound Mile 33.9 and 33.5) — To see the historic Gasconade River Bridge, look for turnoffs to the south on either side of the new bridge, which opened Aug. 2, 2019. The original bridge's four spans include two Parker Trusses, one Pratt Truss and a Warren Pony Truss. The bridge was built from 1922 to 1924, before Route 66 was born. Even after the westbound lanes of Interstate 44 were built in the mid-1950s, the old bridge carried eastbound highway traffic into the 1960s and local traffic until December 18, 2014, when it was closed because of extensive deterioration. Nine years of efforts to save the bridge from demolition were successful on Sept. 7, 2023, when the Missouri Department of Transportation transferred the bridge's ownership to the Route 66 Association of Missouri, which hopes to rehabilitate it for pedestrian and bicycle use. Pedestrian access to the bridge has been fenced off for safety reasons until it can be stabilized. Actually, this was an historic site a century before Route 66. The first cabin constructed by a white man in what became Laclede County was built on the west side of the river by Jesse Ballew, a North Carolina native, between 1817 and 1820. Ballew may have been working for frontiersman Daniel Boone's company at the time.

Mile 2.5 (Eastbound Mile 33.5) — Just west of the old bridge, Eden Resort was on the hill to the south. Rittenhouse's 1946 tour guide called it "one of the best accommodations in this region." According to the Winter 1995 edition of Show Me Route 66 magazine, Eden "was a popular resort for float trips and camping on the Gasconade River, used mostly by locals and vacationers. In 1935 there were 14 cabins, renting for \$1.50-\$3.00." A 1955 ad in the Kansas City Star promoted Eden Resort as an "Ideal Vacation Spot" for family groups and honeymooners. On the opposite side of Route 66 was Eden Roadside Park, which, according to Rittenhouse, had stone picnic tables in 1946. Construction of I-44 in 1956 demolished the resort's bricked entrance and bus stop, although it remained open until 1973, when owner Helen Dickerson sold it to World Renewal Inc.

Mile 2.6 (Eastbound Mile 33.4) – Take a quick glance across I-44 to see where the original alignment of Route 66 continued on the north side. Until all lanes of I-44 were completed, motorists in this area used Route 66 for eastbound travel in some locations, westbound travel in others.


Mile 4.2 (Eastbound Mile 31.8) — Junction with Highway N indicates where, if you're westbound today, Route 66 returned to the south side of the present I-44.

Mile 5.1 (Eastbound Mile 30.9) — Pull to the right (north) side of the road just before the storage buildings on the left. Look through the trees on the right to see the debrisfilled foundation of what was a large, two-story building built for J.P. Headen's Station. It changed hands many times, becoming an early location of Geno's, a popular pizza place and bar (before it moved farther west), then the Save U More gas station run many years by Merle Kelly and later by Bill Lynch. The last business in the building was Hidden Valley Gifts. The building was demolished in the winter of 1992. The abandoned roadbed to the west, between this site and the former Andy's Midway, was the original road to Stoutland.

Mile 5.2 (Eastbound Mile 30.8) — Junction of highways T and N. At the northeast corner was the Midway Restaurant, known as Andy's Midway when owned by Andy and Grace Elliott, who had moved their restaurant east across Highway T to a new building. Andy Elliott also built a Shell station at the new location. Later, he leased the station to the Stombaugh Brothers. Today, the property is the fenced-in site of TNI trucking.

NOTE: Route 66 enthusiasts who want to drive every mile of existing pavement should cross the overpass to the north side of 1-44, then turn right (east) on the deadend outer road, Hidden Hills Road (road sign missing on east side, early 2024). Reset your trip meter at zero as you turn on the road. At .8 mile, you'll notice a change in pavement. This is approximately where westbound Route 66 returned to the south side of the future I-44. Traveling east, Sunrise View Tourist Court and Standard Station was the first business on this segment of Route 66. The house on the left at mile 1.1 was part of Sunrise View, and the cedars indicate where the gas pumps were. Sunrise View was built in 1926 by Lee and Marie Moore. The six log cabins (with community showers) rented for \$1 to \$1.50 each night during the summer season only. Sunrise View stayed in operation until the mid-1950s, when 1-44 was built One youngster remembered watching the 1952 presidential conventions at the Sunrise View because it had a TV, still a rarity in those days. Across from Sunrise View, on the south side, was Cedar Crest store, cabins and station, at one time operated by Jim Harrison. Just east of Sunrise View (just past a lightblue house today), a promoter in 1971 dug a well, built a gravel parking lot and erected a tall sign identifying it as "God's Well." Directly in front of the concrete-block well house were five water fountains. The owner advertised in the Kansas City Star that Christ had appeared at the well three times. The water was promoted to have curative benefits and shipped all over the country, but God's Well was short-lived as a tourist attraction. Rock Ridge Store and Station was on the north side at the 1.5-mile mark, where a newer house and garage sit today. The Rock Ridge well house still can be seen. George and Alice Hugle owned the business in the early 1940s. Lloyd and Sylvia Engle bought Rock Ridge Store and Station in 1948 after he retired from Shell Oil Refinery in Illinois and came to the Ozarks. "He had driven through the area and loved it so much he moved his wife and daughter here," a granddaughter related. Lloyd died in 1951 or 1952. Later, the Rock Ridge Store was owned by George Perkins, then Warren Nusbaum. Alonzo and Julia Burgess managed Rock Ridge for Nusbaum for 10 years until the new highway came through in the 1970s. You'll see the wellpreserved remains of Al Harper's Skelly Station, with its curbed driveway, on the left at the 2.3-mile mark. Charley Gilmore built the station at the same time I-44 was built, because for a few years this segment of Route 66 still was being used as I-44's westbound lanes. Estill Clay, the first employee, remembered pumping the first tank of gas at the station. Al Harper was the subsequent operator. You can follow the old pavement for 2.6 miles, to the second dead-end sign, to see where Route 66 crossed the future I-44 again as it approached the Gasconade River Bridge.





2024 LACLEDE COUNTY ROUTE 66 GUIDE & MAP

#### Note: Buildings and landmarks from the Route 66 era that still can be seen are boldfaced.

Mile 10.4 (Eastbound Mile 25.6) — From Highway F (the I-44 overpass at exit 135), turn west on Route 66, the outer road. Route 66 now is on the north side of I-44.

Mile 10.9 (Eastbound Mile 25.1) — The curve across from Willard Quarry is about where Route 66 originally crossed from the south side of the future I-44.

Mile 11.3 (Eastbound Mile 24.7) — The Lebanon I-44 Speedway was built by Bill Willard and opened as a dirt track in 1983. It has been converted to asphalt twice, most recently in 2010, and is known as one of the finest racing facilities in the Midwest. Nationally known drivers such as Rich Volger, Tony Stewart, Steve Butler and Steve Carlson have found the speedway to their liking, while drivers such as Mike Wallace, Jamie McMurray and Carl Edwards used the track to help vault their careers.

Mile 11.6 (Eastbound Mile 24.4) — A sign advertising CAFÉ, FRIED CHICKEN and HOME MADE PIE and a rocket that once stood along the road are all that are left from the Satellite Cafe and Phillips 66 Space Station, just west of the Lebanon I-44 Speedway. (Don't be surprised to see cattle grazing on the site.) Loren and Norma Alloway operated the café, and LeRoy Hawkins ran the station. They closed in the 1970s. The old cafe building burned in 1999. The original counter and stools from the café are on display in the Lebanon Route 66 Museum.

Mile 12.4 (Eastbound Mile 23.6) — Now apartments, 4 Acre Court, on your right (north), was called 4 Acre Camp when built in 1939 by Ray Coleman and Blackie Walters. According to the 2002 book "Route 66: Laclede County Memories, 1926-1957," it included "family units and a campground, along with the station/residence in front." Phillips 66 and Tydol gas were sold at various times. In November 1963, Mr. and Mrs. Jack Guzan were the new owners. One cottage burned in 2003. Four cottages and the main building remain. Note the bell hanging in front.

Mile 12.7 (Eastbound Mile 23.3) – Past the "Butcher Beef" sign: Only the foundation of the restaurant and, if you look closely, the two pedestals that once



The Munger Moss Motel after installation of its now-iconic sign and arch over its entrance, plus the bricking of the units. Probably late 1950s.

PAGE

#### **SLEEPER TO WRINK'S**

supported flag poles and an arch over the entrance remain - both can be seen from the highway -from a landmark Route 66 motel and restaurant known by two names. The Vesta Court opened in 1937 with several cabins. Clayton Lein bought it after spending a night there in 1942 and added a restaurant in 1947. In 1956, Vesta Court was advertised as a "Motor-Motel having 23 modern units, a restaurant and a Texaco gas station." Forrest "Tiny" and Marie Luper bought the Vesta Court on July 4, 1957. "The name was changed to El Rancho Motel and we began to remodel and redo the property, plus we had to move 42 Shetland ponies to the Ozarks," Marie recalled years later. Five weeks after they bought the motel, Forrest Luper, 54, died. Marie and her second husband, Bill G. Williams, sold the El Rancho in 1958 but later owned the Holiday Motel in Lebanon. Marie was inducted into the Laclede County Route 66 Wall of Fame in 2024.

Mile 13.0 (Eastbound Mile 23.0) — At northeast corner of Grandview Road and Route 66, you can see the foundation of the Skyline Café along the highway and, if you look carefully amid the mobile homes, one rock building from the 12-unit Skyline Motel, originally owned by Jack and Mae Church. In November 1951, Mr. and Mrs. Verle Smith became managers of the café, which was open until midnight daily and advertised quality food, excellent service and a friendly atmosphere. The café was owned by Fern Frandenburg when it closed in 1967. The café was destroyed in a November 1968 fire. A sale was held at the Skyline Motel in July 1971. The units were razed in 1990.

Mile 13.8 (Eastbound 22.2) — K and T New Deluxe Court was in this general area. "When I-44 was being built it went right through the property where K and T Courts was," Gus Sorenson recalls. Sorenson is the grandson of Thomas Viggo, the "T" in K and T Courts. "The 'K' was for Ken Knox; he was the husband of my grandmother's sister, Louis Gehl Knox." Sorenson remembers that Viggo "bought one of the cabins at auction and made it into a house on what is now Pennington Drive."

Mile 14.1 (Eastbound 21.9) — Scotty's Tourist City, with three cabins, a café with eight stools and two tables, and a Skelly station/liquor store, was on the right (north) between today's Westgate Trailers and S&S Recycling/U-Pull-It. Dennis Scott was the owner. Joe Sonderman writes in "Route 66 in the Missouri Ozarks": "The café offered just nine items, from a 25¢ hamburger to a southern fried chicken dinner for \$1." One building remains but is unrecognizable because of additions. The Silver Slipper was open seven days a week from 9 a.m. to 1:30 a.m. featuring beer, sandwiches and dancing.

Mile 14.2 (Eastbound Mile 21.8) — Across 1-44 on the left (south), just before the "FOOD-EXIT 130" sign, is the approximate location of the 66 Motel, built about 1940 as Weideman's Court. It later was operated by Mr. and Mrs. Adrin J. Lowry Jr. and Sr. The 66 Motel closed in 1962 after construction of Interstate 44 left it on the south frontage road (now Highway MM) with limited access from travelers. It was destroyed in a fire April 1, 1968. A statuesque sign remained at the edge of the property as late as July 24, 1977, when a photo appeared in the Los Angeles Times.

Mile 14.7 (Eastbound Mile 21.3) -- Arrive in Lebanon (1930 population: 3,562). Opposite the city-limits sign, on the south side of Route 66, is where Harry "Shorty" Jones opened a Shell station in the late 1920s. Harry died in 1946, and Bill Jones Sr. took over the station, operating it until 1956 when it was torn down for the construction of Interstate 44. Bill Jones Jr. can pinpoint the station's exact location, because Route 66 now curves at that spot. The family still owned land across Interstate 44, so Bill Sr. opened Bill's Garage there. Bill Jr. later ran the garage for 10 years before retiring. Bill was president of the Lebanon-Laclede County Route 66 Society from 2016 to 2020.

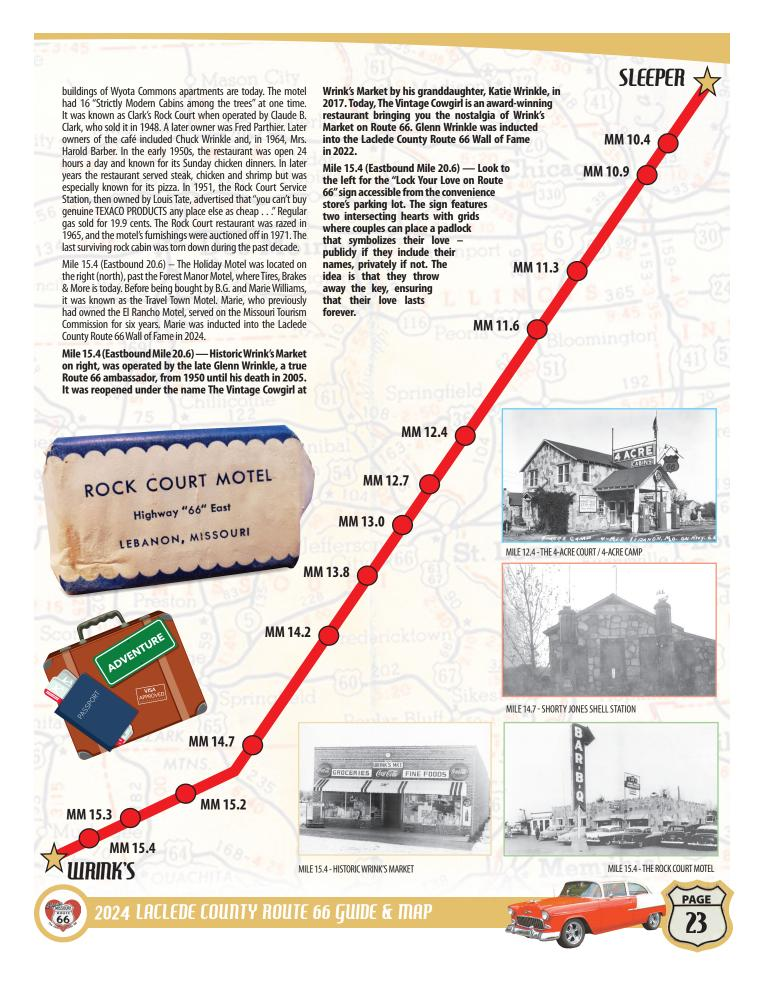
Mile 15.2 (Eastbound Mile 20.8) — The beautiful neon sian on the left belonas to the iconic Munaer Moss Motel, with gift shop, featured in many Route 66 books and Lebanon's best-known Route 66 landmark. Pete and Jesse Hudson operated the Munger-Moss sandwich shop, known for its barbecue, on the old alignment of Route 66 at Devils Elbow. In 1945, after their restaurant was cut off from the new four-lane Route 66, they moved it into a Lebanon building that previously had housed the Chicken Shanty. The Hudsons built the Munger Moss Motor Court the following year. Bob and Ramona Lehman bought the motel June 1, 1971. Bob died in 2019. Ramona died in 2023 after 52 years of ownership. Among its early customers: Harry James and his band when performing at Fort Leonard Wood. The long-gone Munger Moss Restaurant, owned in the 1950s by Jack Sponseller, was open from 6 a.m. to midnight in 1959. It was located on the site of the newer brick building to the west. The Munger Moss originally had gas pumps, and another small gas station was across the street to the north. As of the start of 2024, the Munger Moss remains under the ownership of the Lehmans' daughters. Bob and Ramona Lehman were inducted into the Laclede County Route 66 Wall of Fame in 2022.

Mile 15.2 (Eastbound Mile 20.8) — Across Route 66 from the Munger Moss, check out the Route 66 mural inside the newly renamed Bowlmor Lanes RT 66. Artist Garrett Sixone Jackson describes the mural as "a massive illustrated journey io a trip down Historic Route 66 through Missouri. Starting in STL, traveling through the Ozarks and ending on the state line in Joplin, this visual voyage has scenes of Jesse James, Bennett Spring, Ha Ha Tonka, and includes the Spirit of St. Louis and the Hubble space telescope. There are many other treats for the eyes hidden throughout the work."

Mile 15.3 (Eastbound Mile 20.7) — The driveway on the right (north), just past Tires, Brakes & More, originally was for the Green Gables Court, built in 1941, consisting of four cabins with attached garages. Later, the cabins were connected and the garages converted into additional rooms for the renamed Forest Manor Motel. Elsie and Lee Kimes purchased the motel in 1941 and operated it into the mid-1950s. James and Arla Pape bought it in 1973, selling three years later when the gas shortage decimated business. The motel closed in 2017 and was demolished in 2023. Redevelopment is planned.

Mile 15.4 (Eastbound Mile 20.6) — Rock Court Motel and Café was located west of the Munger Moss, where the back

"GET YOUR KICKS ON ROUTE 66"



#### **WRINK'S TO HIGHWAY 5**

#### Note: Buildings and landmarks from the Route 66 era that still can be seen are boldfaced.

Mile 15.5 (Eastbound Mile 20.5) — Route 66 turns right (west) at the Munger Moss billboard, just past Wrink's Market.

Mile 15.6 (Eastbound Mile 20.4) — The vacant lot on the left (south side) was the site of the Bell Restaurant, built by Clinton Bell in 1964. The restaurant closed in late 2011 following the death of Darrell Martin, who had bought it from Bell in 1974. It was demolished in 2013. Future President Barack Obama campaigned there on July 30, 2008, prompting the Bell to be mentioned in Newsweek magazine. **Several units of the adjoining Bell Motel survive as Mary's Budget Inn.** 

Mile 15.7 (Eastbound Mile 20.3) —Bill Walters announced a new, modern Standard station at this location in 1963, when the highway was City Route 66, later moving his station closer to I-44. The building, in later years used for a car lot, was torn down in 2020.

Mile 15.7 (Eastbound Mile 20.3) — On the left (south side), the block building that now houses Shaggy Shears Pet Grooming, from 1960 to 1982 was the popular Big Wig Drive-In, home of the Big Wig Steak, a breaded-beef sandwich in a hoagie bun with homemade hot sauce. "I sold those things by the carload," owner Bernie Bollig remembered. Bernie died Jan. 20, 2017, the morning after he was interviewed about the Big Wig. Read the interview at LebanonRoute66.com.

Mile 15.8 (Eastbound Mile 20.2) — On the right (north side), the former Speaker's Mobil is virtually unchanged from its later Route 66 days. The first gas station on the site was built by Tom Bacon when Route 66 came through town in 1926. According to a 1934 business directory, Bacon also had a tourist camp with cabins. The station sold Shell products but switched to White Eagle (a predecessor of Mobil) in 1933 when Bacon's son-in-law, Thorny Speaker, took over. The Speaker family, through their Home Oil Co., became a distributor of Mobil products, selling gasoline, diesel fuel, fuel oil, hydraulic oil and industrial oil by the truckload over a wide area. The station you see today was built in 1952 and closed in the late 1990s. A family propane business continued until 2004. You still can see the ghost of the Mobil Pegasus at the top. The Bacon-Spears family was inducted into the Laclede County Route 66 Wall of Fame in 2023.

Mile 15.8 (Eastbound Mile 20.2) — On the left, across from Speaker's Mobil, was the Del-Ray Motel, owned by Ray and Gladys Reid. The motel had a Phillips 66 gas station operated by Tolliver Jones. The last three units were torn down in 2019.

Mile 15.9 (Eastbound Mile 20.1) — The construction of State Road No. 14 – soon to be renamed Route 66 – through Lebanon in 1925 and 1926 meant traffic would bypass the business district downtown. An arched sign over Millcreek Road (on the right at the stoplight) once enticed visitors to turn off Route 66 and drive downtown. The sign welcomed tourists with the words, "Our Town, Your Town," the winning slogan in a Chamber of Commerce contest. A similar sign was built across Springfield Road. Reproductions of the arch are at Boswell Park. You can see from the private driveway on the right how Millcreek Road originally curved toward downtown. A small Standard Oil station once stood to the right of the old alignment.

Mile 16.1 (Eastbound Mile 19.9) — The stately mansion at the intersection of Sherman Avenue on the right

reopened to the public in 2018 after eight months of remodeling and restoration as The Manor House Inn, a bed-and-breakfast targeting Route 66 travelers. The ambitious project by new owners Randy and Bronwen Palilla and Jason and Michelle Cochran returned the home to its earlier role on The Mother Road. From 1932 until the early 1970s, the building provided overnight accommodations to Route 66 travelers under the names Lenz Tourist Home, Lenz Homotel – an amalgamation of "home" and "motel" – and, in its later years, simply the Lenz Motel, operated by William and Ethel Lenz. The Lenz family was inducted into the Laclede County Route 66 Wall of Fame in 2023.

Mile 16.2 (Eastbound Mile 19.8) — Across from today's Cowan Civic Center, on the site of Sing Rental, was Camp Joy, with 400 feet of Route 66 frontage, believed to be Lebanon's second tourist camp. In June 1927, when Route 66 was a two-lane gravel road, Mr. and Mrs. C.E. Spears and their son and his wife, Mr. and Mrs. E.G. Spears, bought the city block that was bordered by Route 66, Catlin Avenue, Spiller Avenue and Sherman Avenue after counting the out-of-state cars that passed by over a three-day period. The original cabins were built in a "U" facing the highway. The operation also included a Standard (later Sinclair) gas station and, across Catlin Avenue, the Blue Bird Café, operated by a family member. Later known as the Joy Motel, it stayed in the Spears family until 1971. The last surviving cabin was donated in 2019 to the Lebanon-Laclede County Route 66 Society for restoration and is now on display at Boswell Park. The Spears family was inducted into the Laclede County Route 66 Wall of Fame in 2022.

Mile 16.3 (Eastbound Mile 19.7) — The west side of the building on the right at 379 E. Elm, was the Blue Bird Café, a popular spot for overnight guests at Camp Joy. In Route 66 days, the café was open until 11:30 p.m. In March 1953, Mr. and Mrs. Tom Saunders sold the café to Fred Irvin and Lavaughn Rubottom, who renamed it Yellow Jacket No. 2. It was the Blue Bird Café again in 1963 when it was bought by Sidney Everett.

#### Mile 16.3 (Eastbound Mile 19.7) — The canopy is gone and the roofline has changed, but the building that houses Mike-E-Auto Sales was the Pat O'Quinn DX Station until 1948, when Elvin Tyre bought it. J.A. Loney was a prior owner.


Mile 16.4 (Eastbound Mile 19.6) — The white-block Pro-Tech Auto Repair on the right is on the site of the Street Car Grill, which operated from 1937 to 1961. According to historian Kirk Pearce, the business consisted of two former street cars that were brought from St. Louis to Lebanon and joined together. It had several owners and managers through the years, including Perk Loney, an Allen, and Alta Weaver, but Andy Liebl Jr. operated it the longest, when it was known as Andy's Street Car Grill. The restaurant boasted "The Finest Foods In The Ozarks Served Here" and was known for "Andy's Famous Fried Domestic Rabbit." Charley and Berniece Getz were the last owners.

Mile 16.4 (Eastbound Mile 19.6) — Orchard Hills Package Store on the northeast corner of Elm and Washington still has the look of its original purpose as Carter and Lawson's first Lebanon gas station, featuring Barnsdall gas (later Phillips 66) and Quaker State Oil. The garage on the right end was added in the 1960s. Harold Lucas was a later owner. A gas station operated here until 1971, when then-owner Dean Elmore moved his package store from its original 1946 location, farther west on Route 66. Orchard Hills celebrated its 75th anniversary on Route 66 in 2021. Another Carter and Lawson station was on the southeast corner of Elm and Jackson.

Mile 16.4 (Eastbound Mile 19.6) — Best known as the old Wood & Goss DX service station, the building at the southeast corner of Elm Street/Route 66 and Adams Avenue has been restored to honor its DX heritage since being bought by the Weaver family in 2014 as an office for their car lot. Across the street to the west was Owens Conoco, which no longer stands.

Mile 16.4 (Eastbound Mile 19.6) — The building housing Jude's Coffee Company with big glass windows at 211 E. Elm was erected after World War II by S.H. (Harry) Winsor for his Winsor Motor Co., a Lincoln-Mercury and Kaiser-Frazer dealership that he had until 1957. Winsor also built a Shell gas station in what today is the parking lot. "He wanted the Shell name because there weren't any for many miles," his granddaughter recalled. Winsor's son-in-law, John Klug, held the Shell franchise. In 1948, Norris Montgomery bought the Johnson Chevrolet Used Car Department, also between Washington and Adams. In the early 1950s, Weidemier Chevrolet Co. and Barber & McCrory, "Your Nash Dealer," were in this location.

Mile 16.5 (Eastbound Mile 19.5) — The northeast corner of Highway 5, the present site of Walgreens, is best remembered as the former site of the Greyhound Post House ("Delicious Sandwiches-Coffee-Drinks"). Until 1947, the business was known as the Union Bus Station, owned and operated by Alma



The Bell Motel and Restaurant were located on the south side of Route 66 just west of the Wyota Commons apartments, formerly the Wyota Inn





and Joe Knight. "With the establishment of a new bus station at Highway 5 and Route 66, Lebanon emerged as a favorite short-distance weekend travel destination for (Fort Leonard Wood) soldiers in training . . . " according to the Feb. 1, 1942, Springfield News & Leader. The depot also sold Standard gasoline. Next to the bus station, on the northwest corner of Adams and Route 66, was the Lowrance Sindair Station (owned in 1956 by Paul Jones), which was a Volkswagen dealer shortly before being torn down in 1970 for Johnson-Hough Ford's new building. The Ozark Cafe, also known as the Ozark Sandwich and Gift Shop, was on the south side of the street. It was bought by Leonard and Vicky Hays in 1948 and remodeled in 1956-57. John Ellis bought the business in 1960. It closed in 1966. The Ozark Cafe had the first franchise in the area to serve broasted chicken. The vacant gas station on the southeast corner was built as a Texaco in the 1950s.

Mile 16.5 (Eastbound Mile 19.5) — We know that the Nelson Service Station (southwest corner) wasn't the only gas station at the Route 66-Highway 5 intersection in the 1920s. At the northeast corner, where Walgreens is today, J. Ward Owen operated the the Log Cabin Filling Station. A 1928 ad lists the National Highway Garage "on Main Street of America at Junction of Highway No. 66 and No. 5." The garage offered the "Only Complete Wrecking Service Between St. Louis and

MILE 16.5 - LOG CABIN FILLING STATION

MM 16.4

MM 16.5

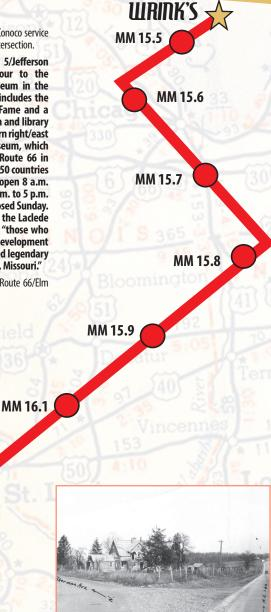
HIGHWAY 5

Springfield." A 1934 business directory lists a Conoco service station operated by Twyman Edwards at this intersection.

NOTE: Turn left (south) at the Highway 5/Jefferson Avenue intersection for a short detour to the Lebanon-Laclede County Route 66 Museum in the Lebanon-Laclede County Library, which includes the new Laclede County Route 66 Wall of Fame and a Route 66-themed gift shop. The museum and library are located at the first stoplight south (turn right/east at the light). The 3,500-square foot museum, which opened in 2004, honors the legacy of Route 66 in Laclede County. It attracted visitors from 50 countries and 50 states last year. The museum is open 8 a.m. to 8 p.m. Monday through Thursday, 8 a.m. to 5 p.m. Friday and 10 a.m. to 4 p.m. Saturday. Closed Sunday. Admission is free. Make sure you see the the Laclede County Route 66 Wall of Fame honoring "those who made exceptional contributions to the development or promotion of Route 66 or who operated legendary businesses on Route 66 in Laclede County, Missouri."

Return to the intersection of Highway 5 and Route 66/Elm Street. Turn left/west. Mileage resumes at 16.5.

MM 16.2



MILE 16.1 - THE LENZ HOMOTEL



MILE 16.4 - ANDY'S STREET CAR GRILL



2 DA

MILE 16.2 - CAMP JOY

MM 16.3

PAGE 25

A COLOR

#### **HIGHWAY 5 TO WEST LEBANON**

#### Note: Buildings and landmarks from the Route 66 era that still can be seen are boldfaced.

Mile 16.5 (Eastbound Mile 19.5) — Continue west on Route 66 (Elm Street) across Highway 5, then pull into a parking lot so you can imagine what used to be. You are in "Nelsonville." Historian Ross Malone notes that in 1897, the Nelson apple orchard was the largest in the world with 138,000 trees on 2,300 acres. When Route 66 was being built through Lebanon, Col. Arthur T. Nelson owned the 40 acres of land on this side of Highway 5. He gave the state the right-of-way through his land, and, as reported in a 1926 Lebanon newspaper, he "began the establishing of what has grown into a village in itself, with filling station, the inn, cottages for tourists, each cottage distinguished by the name of a State, equipped with beds and facilities for cooking, toilet accommodations, restrooms – everything for the comfort and convenience of travelers." The filling station was on the southwest corner, where the supermarket is today. To the west, Nelson built the eight-cabin Top O' The Ozarks Inn in 1926, followed in 1931 by Nelson Tavern, a restaurant and hotel. In 1934, on the northwest corner, Nelson built the stone cottages of Nelson's Dream Village, which, according to a Lebanon newspaper, he "planned to be the most beautiful and modern cabin accommodations on the highways of the middle west . . .' You'll see a replica of the fountain from Nelson's Dream Village in Boswell Park in a few minutes. The Nelson family was inducted into the Laclede County Route 66 Wall of Fame in 2022. For more about Nelsonville, visit www.LebanonRoute66.com.

Mile 16.7 (Eastbound Mile 19.3) — Claxton Hotel and Truck Stop (selling Marathon gas) was listed in a 1934 business directory. Known as Caldwell's Truck Stop and Café after Dave Caldwell bought it in 1949, the business was on the left (south side), where Ed Morse Ford's Used Cars and Trucks are today. Joe Sonderman writes in "Route 66 in the Missouri Ozarks" that Caldwell's son-in-law, Barney Brown, took over in 1954 and that the business closed in 1971. The Dairy Queen was just past the truck stop.

Mile 16.7 (Eastbound Mile 19.3) — It's gone now, but the usedcar lot on the right was the site of the unusual-looking Silent Nite Tourist Home, operated by James D. and Myrtle Stanton from 1937 until shortly after Interstate 44 opened and traffic on old Route 66 diminished. The building was Dr. L.N. Carter's chiropractic clinic in 1958 and remained a chiropractic office for many years.

Mile 16.8 (Eastbound Mile 19.2) — The white-frame building with pitched roof on the right, just past Ed Morse Chevrolet's used-car lot, was the North Star Café in Route 66 days.

Mile 16.8 (Eastbound Mile 19.2) — The intersection at Jackson Street (the first stoplight west of Highway 5) was important to Route 66 commerce, and two of the business buildings from that era still stand. On the northeast corner (right side), most recently a car lot for Day Enterprises, was Carter and Lawson's second Lebanon station, which sold Mobilgas. Charlie Lane operated the station in the 1950s. Lynn Stowe later was its longtime operator. On the left, on the southeast corner, is **Črow Paint and Glass**, originally the home of H.V. Wallick Motor Sales, built in 1946, a Buick and Oldsmobile dealer. Wallick bought the land from the Wrinkle family in 1946 for \$1,400 and a 1941 Pontiac Silver Streak. On the southwest corner, the large metal building is on the site of the old American Legion hall. An ad from the early 1950s lists Dean & Jacobs Motor Co., a dealer

PAGE

of Hudson cars and White and Case farm machinery, at the northwest corner which Lake Regional Home Health uses today. The Dean & Jacobs building suffered extensive damage in a 1952 fire. Later, it was the site of Welch Buick and, starting in 1960, Hugh Palmer Motor Co., a Lincoln-Mercury dealer. A Phillips 66 station also was at the northwest corner until the car dealership expanded.

Mile 16.8 (Eastbound Mile 19.2) — On the left, the second building from the corner on the south side, now RE/MAX Next Generation, is on the site of Norman & Dickinson Sinclair. The empty lot on the north side, most recently a lumber yard, housed a Kaiser-Frazier dealership in Route 66 days.

Mile 17.0 (Eastbound Mile 19.0) — Turn left/south into Route 66-themed Boswell Park, then make a guick right onto 66 Mural Drive, which takes you to three Route 66 attractions: three Route 66 murals, the replica fountain from Nelson's Dream Village and, on the hill, the last surviving cabin from Camp Joy, one of Lebanon's first tourist camps. Pose your car in front of the first mural, which depicts an iconic 1957 Chevrolet driving Route 66 at the entrance of Lebanon. The middle mural is a tribute to the Nelson family, which donated much of the land for Route 66 in Lebanon and later operated Nelson's Dream Village and the Nelson Tavern at the Route 66 intersection with Missouri 5. The third mural shows a 1929 Texaco gas truck crossing the Gasconade River Bridge in eastern Laclede County. The mural images were kiln-fired into the ceramic tiles in Spain. See the plague on the back of the first mural for a list of donors to the \$75,000 project. The Camp Joy cabin was moved from its original location on Catlin Street in 2019 following restoration by the Lebanon-Laclede County Route 66 Society. Make sure you read the story of Camp Joy on the cabin's north wall. Also note the two "Our Town, Your Town" arches over sidewalks, a tribute to the arches that once welcomed Route 66 travelers to Lebanon. The park playground and the amphitheater also have a Route 66 theme. Boswell Park is the site of the annual Lebanon Route 66 Festival, which is Saturday, June 1, in 2024.

Mile 17.2 (Eastbound Mile 18.8) — Lebanon's Campbell 66 Express depot was on the left (south side), where the garage for Justice Furniture is today.

Mile 17.4 (Eastbound Mile 18.6) — Owl Tavern was on the right, just past where Rogers Auto Salvage is today.

Mile 17.6 (Eastbound Mile 18.4) — On the left, at the corner of Bland Road and Route 66, was Lowther Oil Co.

Mile 17.7 (Eastbound Mile 18.3) — Gene Barnett's Skating Rink was on the right at the northwest corner of Howard Drive and Route 66.

Mile 17.8 (Eastbound Mile 18.2) — Red Fox Motel on the right (north side), now a pawn shop with apartments, was advertised in 1960 as being AAA approved and Duncan Hines recommended. A postcard's description of the Red Fox: "Twelve fully modern units, equipped with fine Mengel furniture and Englander Super Hotel Mattresses, Automatic Panel Ray Heat with thermostat control. Ceramic tiled showers, Air cooled, fully insulated. Reasonable Rates." Percy and Margaret Alexander owned the Red Fox from 1954 to 1962 during its prime. Before the Red Fox was built, Snortie's Barbecue, run by Harry Smart, and later Roy Dees' Blue Line Tavern were located to the rear of the site.

Mile 18.1 (Eastbound Mile 17.9) — Horseshoe Pond, on the right, was a popular spot for fishing, swimming and other recreational activities. The pond originally extended across what's now Route 66/Elm Street, but the east end was filled in so the road could be straightened. This was outside the Lebanon city limits during most of the Route 66 era.

Mile 18.2 (Eastbound Mile 17.8) — The boarded-up Route 66 Motel (south side) was the White Sands Motel when Dale and R.G. Lillard built it. Some of the material came from old Army barracks at Fort Leonard Wood. The White Sands featured 32 rooms, air conditioning, with free TV, wall-to-wall carpets, panel ray heat, tub and shower and room phones. A restaurant and service station were next door. It also had a swimming pool. The two-story wing, where the new Marketplace on Route 66 is today, was demolished in 2021. The developer plans to remodel and reopen the single-story units.

Mile 18.3 (Eastbound Mile 17.7) — The Shepherd Hills Motel and Restaurant, plus Standard station, also was built by Dale and R.G. Lillard. Today, with only the east and south wings remaining from the original U-shaped complex, it's the Americas Best Value Inn. The original motel featured free TV and AM-FM radios, telephones in every room, a heated swimming pool, a children's playground and family rates. At one time it was a Best Western. The restaurant seated 250. It included two dining rooms, a banquet room and a coffee shop. The complex included a beauty shop, a barber shop and the Shepherd Hills Gift Shop, operated by the Reid family, a predecessor to today's famous Shepherd Hills Factory Outlets. Shepherd Hills Motel and Restaurant were widely known for good food and the rocks on the roof of both the motel and the restaurant.

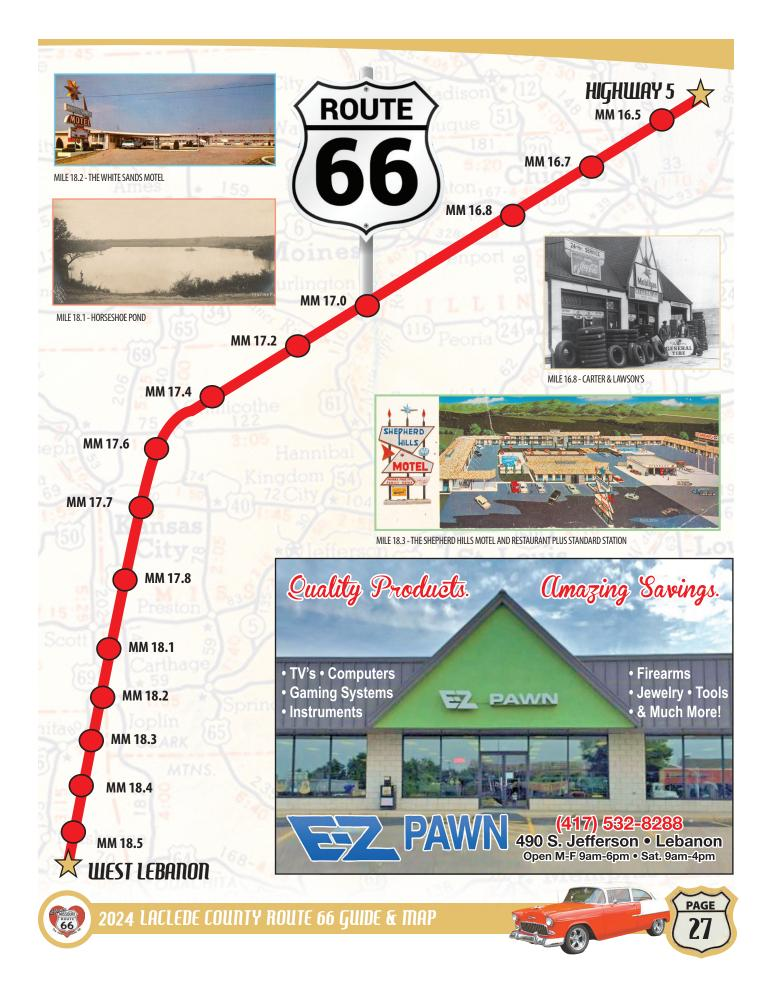
Mile 18.3 (Eastbound Mile 17.7) — Circle Drive Truck Stop built in 1957, was on the left (south side) between today's Dowd's Catfish and BBQ and Shepherd Hills Factory Outlets. The truck stop sold Phillips 66 gas. Kermit and Phyllis Fletcher owned it from 1957 to 1962. Son Mickey W. Fletcher says the truck stop was open 24 hours a day, 365 days a year. Kermit was the mechanic and on-call all the time. "Dad could never get all the grease off his hands until many years after he left the station," son Mickey recalls. Several of the Fletchers' sons, particularly Bobby and Richard, worked as attendants and helped Kermit with the mechanic work when needed. The separately owned Circle Drive Cafe was on the north side of the station.

Mile 18.4 (Eastbound Mile 17.6) — On the left (south side), approximately where Waffle House is today, was the 66 Sunset Lodge, built by Olen and June Boston in the late 1950s. Rea and Ida Reid bought it on Jan. 1, 1961, renamed it the Capri Motel and expanded it to 10 rooms. Its post cards promoted these features: "Courtesy Coffee in Rooms, Air-Conditioned, Free TV, Hot Water Heat, Carpeted, Tile Baths." In 1972, Ida Reid opened Shepherd Hills Factory Outlets for the first time. Now, the Reid family's business is one of Lebanon's biggest tourist attractions. In 2023, co-owner Rod Reid was appointed by President Biden to serve on the federal Route 66 Centennial Commission.

Mile 18.5 (Eastbound Mile 17.5) — As Route 66 approaches Interstate 44, turn right at the stoplight onto Highway W to continue your Route 66 journey. **On the north side of Jonesy's Travel Center, note the arch declaring "SERVICE ENTRANCE." Some believe that's the same arch that once greeted travelers at the Vesta Court east of Lebanon.** 







#### WEST LEBANON TO CAFFEYVILLE

#### West Lebanon to Caffeyville

#### Note: Buildings and landmarks from the Route 66 era that still can be seen are boldfaced.

Mile 18.5 (Eastbound Mile 17.5) — As Route 66 approaches Interstate 44, turn right at the stoplight onto Highway W to continue your Route 66 journey. "From Lebanon to Springfield, the highway is winding and traverses hilly country," Jack D. Rittenhouse wrote in his 1946 "A Guide Book to Highway 66." He added: "Because of the many resorts between here and Springfield, you will find a gas station at almost every milestone, many equipped with a small garage for elementary repairs."

Mile 19.5 (Eastbound Mile 16.5) — Albert Carlson's General Merchandise Store was on the hill on the right, where a home is today. Carlson, a blacksmith, sharpened and repaired picks, shovels and other tools for construction workers paving Route 66.

Mile 21.2 (Eastbound Mile 14.8) — On the left (south side), across from Dover Road, was the Bungalow Inn, consisting of cabins, a service station and a restaurant. It was razed when 1-44 was constructed in 1957, and the cabins were relocated about a quarter-mile toward Lebanon. From 1939 to 1945, the Bungalow Inn was owned by Gail and Izola Henson. Their daughter, Merylene Henson Dampier, remembers it having six cabins and a restaurant with probably two small tables and a few stools at the counter. "There was a little Ferris wheel in front of our living quarters." Mr. and Mrs. Henson did all the work without hired help. Later, the car of cowboy actor Tom Mix's wife burned at the Bungalow Inn while he was doing a show in Waynesville. According to Bill Wheeler's "Windshield Tour" of Lacede County, Mrs. Mix "was filling up with gas at the station when it suddenly burst into flames. ... The car was destroyed, but the attendants retrieved

PAGE

some valuable jewelry from the car after the burnedout shell cooled down." Merylene adds: "Dad also saved one of Mrs. Mix's fur coats before the flames got too hot." Wheeler wrote: "Tom and his wife were so grateful that they took the owners of the Bungalow out for dinner and gave them tickets to Tom's show in Waynesville." (Tom Mix died in an auto accident on Oct. 12, 1940, so this incident either occurred before that date, or, if afterward, it involved an actor who portrayed Tom Mix on the long-running radio serial, "Tom Mix Ralston Straight Shooters.) Grover Husted may have been a subsequent owner of the Bungalow Inn.

Mile 22.2 (Eastbound Mile 13.8) — Nothing remains of the McClary Motel, Café and Service Station on the north side of Route 66. Irv and Marge McClary moved about 1950 from St. Louis to Lebanon and bought the business. Irv ran the service station, and Marge, an excellent cook, ran the restaurant, working as both chef and waitress. They shared responsibilities for running the motel and lived in the apartment behind the restaurant. The restaurant closed sometime after I-44 opened, but the motel and station still were open when Irv died of a heart attack on Feb. 9, 1961. Marge died Feb. 15, 1970.

Mile 22.7 (Eastbound Mile 13.3) — Go left (south) across overpass at Interstate 44 Exit 123. To the left, toward the Happy Trails RV Center, is a short stretch of Route 66 from when the highway crossed the future I-44. To continue the tour, turn right (west) on the outer road (Campground Road) at Mile 22.9 to see a short segment of the original highway and the former site of the town of Caffeyville, which was virtually razed when I-44 was built in 1957.

Mile 23.0 (Eastbound Mile 13.0) — The closed convenience store on the left is where Dr. Herbert's Shell Station with about six tiny tourist cabins and, later, Press

Barnett's store were located.

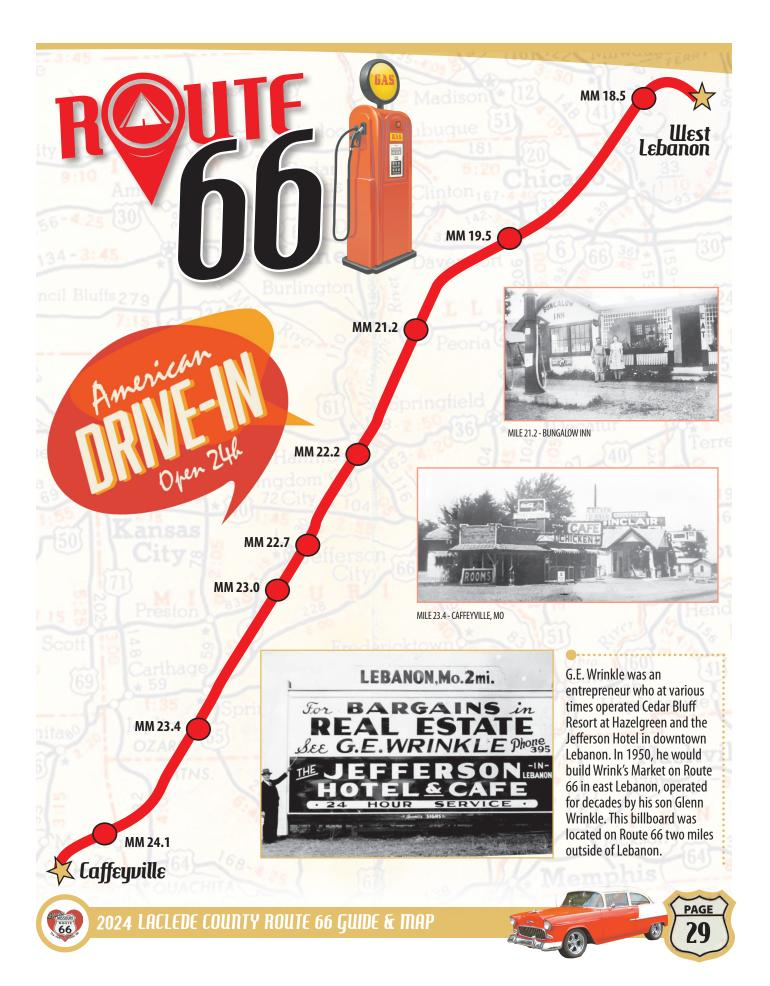
Mile 23.4 (Eastbound Mile 12.6) — The Liberty Free Will Baptist Church is on the left. Turn around in the parking lot. Pause for a minute and try to picture where Route 66 crossed the present-day 1-44. This is where much of Caffeyville was before it was razed for the interstate. On the right was the Chi-K-Go Tourist Court and Tydol (later Sinclair) Station, bought by Jerry Kavale, his wife Beatrice and their family in 1948 and operated until 1960 after being bypassed by I-44. Cabins rented for \$2 and \$3.50 in 1949. The name was changed to "Jerry's" in the late 1950s. Farther east on the right was Kay's Gift Shop, which displayed in front "Ozark Hand Made Baskets." And on the left (north side), across from Kay's Gift Shop, was the Caffeyville Station and Restaurant, depicted in many photos from the era. J. Floyd Caffey was an entrepreneur who sold ice water, then Coca-Cola, to travelers on the Old Wire Road even before Route 66 existed. Seeing a business opportunity in supplying the needs of motorists, Caffey moved to the new route, built a grocery to supply men building the highway, then a cafe and filling station. In 1925 the community became known as Caffeyville. Caffey later added another gas station, a feed mill for grinding corn and wheat, a campground, cabins for overnight guests, a garage, and several rental houses. Caffeyville survived the widening of Route 66 after World War II but not the construction of Interstate 44 in the 1950s when the state bought and razed the entire town. J. Floyd Caffey was inducted into the Laclede County Route 66 Wall of Fame in 2024. To continue your tour, backtrack to the I-44 overpass.

Mile 24.1 (Eastbound Mile 11.9) — Go left (north) across overpass. Return to Highway W and go west.





The first flyer for the Lebanon Route 66 Festival in 2001. Thanks to Jeanette Whipple for contributing to our collection of material.



#### **CAFFEYVILLE TO PHILLIPSBURG**

#### Note: Buildings and landmarks from the Route 66 era that still can be seen are boldfaced.


Mile 24.2 (Eastbound Mile 11.8) — At the I-44 overpass (Exit 123), go west on Highway W.

Mile 25.7 (Eastbound Mile 10.3) — Nothing remains of the Hi-Lite Tourist Court, Cafe, Cabins and "Complete Texaco Service" on the left (south side). "Stop Here and Feel At Home" was the slogan for the business. Operators at various times were Lee Fenton, T.L Greear and Son, and E.H. Stillion.

Mile 26.2 (Eastbound Mile 9.8) — No visible sign remains of the Orchard Grove Station on left, which was razed when I-44 was built.

Mile 27.1 (Eastbound Mile 8.9) — Spring Grove Moravian Church was just past Lonesome Hill Cemetery Road on the right.

Mile 27.2 (Eastbound Mile 8.8) — The narrow wooden bridge on the left leads to the former site of the log building



Butterfield Stagecoach Stop long before there was a Route 66. The stagecoach carried mail and passengers. Fresh horses took over at this location.

Mile 27.5 (Eastbound Mile 8,5) — The rock quarry on the right, usually filled with water, was a source of materials for the construction of Route 66.

Mile 28.7 (Eastbound Mile 7.3) — Just west of the old Frisco underpass (13-foot, 5-inch clearance), Carter and Lawson's Underpass Cafe and Service Station was on the right. The Lebanon-Laclede County Route 66 Society restored the exterior of the old café with the blessing of owner Gary McMillan. Stop and read the informational sign. A metal service station, now gone, was to the right of the cafe. The Route 66 Society is looking for a similar building that can be moved to this location. According to the book "Route 66 in the Missouri Ozarks" by Joe Sonderman: "In 1941, O.E. Carter and Ed Lawson erected a prefabricated gas station west of the Frisco Railroad overpass known as "the Subway! Many truckers had to let the air out of their tires or detour around the 13-foot-5-inch bridge." Westbound truckers then stopped at the

station to refill their tires. Sonderman wrote that in 1950, Carter and Lawson added a café building and moved their operations there from Lebanon. The café, which included a small gift shop, and station closed shortly after four-lane New Route 66 – now Interstate 44 – opened in 1957. The metal station building was removed. The café building at one time was used as a farrowing house for hogs. It's now used for storage.

Mile 29.0 (Eastbound Mile 7.0) — Lee Ervin's DX station was on the left just before today's

I-44 overpass. "It was a marvel of ceramic blue panels and shiny new gas pumps," recalls Steven Long, a child when it opened. "Even the DX logo revolved; it was amazing." Others who operated gas stations at that corner were Lug Massey and George Truitt. Continue west at the overpass.

Mile 29.2 (Eastbound Mile 6.8) — On the right is the remains of a gas station believed to have been built and operated by Standard Oil in the early 1960s. Howard Whitten was an early owner. Later owners were Don Robinson and his father, Lee. The station was still open as late as 1993 and at one time was a Skelly. Stan Adams bought it and the land around it in 1994 and opened the 9-hole Heritage 66 golf course in 1997, with the gas station as the clubhouse. The golf course closed in the 2000s.

Mile 29.4 (Eastbound Mile 6.6) — Straight ahead as Highway A curves was the site of the old Midway Cafe and Camp, established in 1929 by the Bramhall family and taken over in 1931 by Ed and Blanche Shank. A 1932 article about Phillipsburg in the Laclede County Republican described Midway Camp as "modern in every respect. With up-to-date cabins, a nice cozy dining room, it is equipped to take care of tourists in comfort." Midway Camp consisted of a Standard Oil service station, café and five cabins with locked garages. Notorious guests included Bonnie and Clyde and Pretty Boy Floyd. The Carl and Laura Mort family bought the business in 1948. They bought two acres farther back and in 1951 built a new Standard station with a onebay garage and an attached café. They added a motel prior to 1955. A postcard describes the Midway Motel as "Hwy 66 Interstate 44 – Ph. 1603 – Phillipsburg, Mo. Tiled Baths – Air Conditioned – Panel Ray Heat – Cafe – Gifts – Standard Gas – Reasonable Rates – Quiet – off The Highway." The Midway Station, Cafe and Motel closed in 1990. Two of the original cabins, expanded into houses, survive. However, Andy and Brandy Triplett, who own the property, moved two grain bins onto it in 2020 and converted them into The Bins on Old 66, unique overnight lodging. Turn around, return to overpass.

Mile 29.8 (Eastbound Mile 6.2) — Cross overpass into Phillipsburg (population 212 in 1930).

# IT'S A LONG ROAD, BUT IT'S WORTH IT!

We provide classic car restoration services, custom metal fabrication, and repair service on American hot rods, rat rods, street rods, classic trucks and every kind of muscle car.



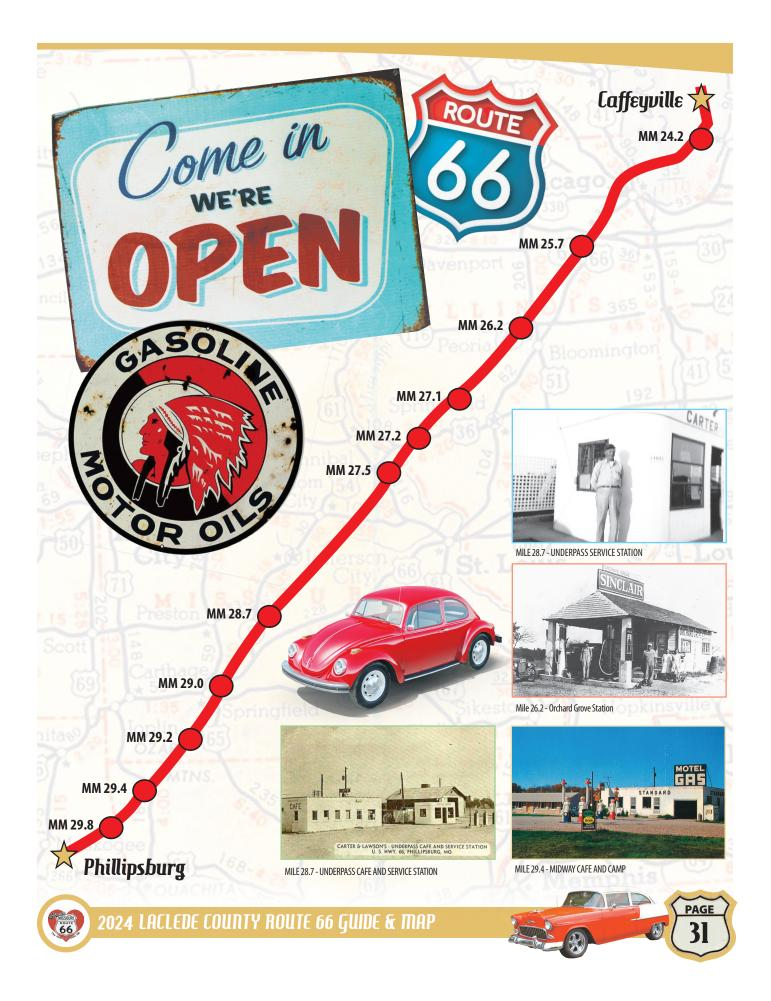






First eastbound vehicle to drive on New Route 66 after its opening at 10:45 a.m. Thursday, Aug. 8, 1957. The Highway 5-32 bridge is in the background.

66



#### PHILLIPSBURG TO WEBSTER COUNTY LINE

#### Note: Buildings and landmarks from the Route 66 era that still can be seen are boldfaced.

Mile 30.1 (Eastbound Mile 5.9) — Turn right (west) on Highway CC at Phillipsburg, drive past the old Phillipsburg High School on the left.

Mile 31.0 (Eastbound Mile 5.0) — The Twin Oaks service station and tourist camp, on the north side, is in the early stages of restoration. The gas station, believed to have been built in 1925, was owned by Sadie McMenus, widow of a Phillipsburg merchant. Other buildings include the restaurant, a water tower that delivered water to the cabins, and one cabin. A mechanic's garage in back, built in 1962, has been remodeled into apartments. The business was named after the many double-trunked oak trees on the property at the time. Across the highway, on the left, is a concrete obelisk that marked the site of a roadside park. "The land for this roadside park was donated by Maud G. Snyder," a plaque reads. The marker has been moved back 30-40 feet from its original location. At one time, the park had a merrygo-round, swings, Ferris wheel, hamburger and ice-cream stands and a dance platform. Gala annual picnics were held there every July through 1938. For more on Twin Oaks, see www.LebanonRoute66.com.

Mile 32.1 (Eastbound Mile 3.9) — Old stucco building

## on right (north side) was the new location of Top o' Th' Ozarks Café after the 1950 fire destroyed the location west of Conway.

Mile 32.4 (Eastbound Mile 3.6) — Alexander's Dairy Joy, owned by Kenneth and Mary Lou Alexander, was on the left, closing in 1958 after I-44 bypassed Route 66. Gene and Irene Durbin bought the business and moved it to West Commercial and Springfield Road in Lebanon. The next owners were Paul and Marolyn Taylor, who operated it from 1972 to 1994. Today, Taylor's Dairy Joy is back on Route 66 next to Wrink's Market.

Mile 32.7 (Eastbound Mile 3.3) — The access road to the second location of the Harris Café was at the curve on the right.

Mile 34.0 (Eastbound Mile 2.0) — Conway city limits. In 1930, Conway's population was 576.

Mile 34.5 (Eastbound Mile 1.5) — The Duk-N Café, operated by Gerry Pettit, and Sinclair Service were on the right (north side).

Mile 34.7 (Eastbound Mile 1.3) — Junction of Highway J (West Jefferson Avenue). To the right (northwest corner, where First State Community Bank is today) was the site of the Harris Tourist Court and Conoco station. Across J to the right, on the northeast corner (present site of the Conway Post Office and Shelter Insurance) was the Harris Cafe, also known as Barney's, opened by Barney and Marie Harris in 1931. Known as "The Home of The Little Round Pie," the café's most-notorious customers were Bonnie and Clyde. The cafe, also known as Barney's, moved a mile east of town in 1953, then to the I-44 and M junction in 1958 as I-44 was built. The third Barney's finally closed in 1965. According to Show Me Route 66 magazine, Winter 1995, Barney's father, S.W. "Sim" Harris, built a Standard station in 1930 on one corner. He also owned the Conoco station and cabins on another corner, a Tydol (later Shell) station on the third corner and his house on the fourth corner. Continue west on CC. The Harris family was inducted into the Laclede County Wall of Fame in 2024.

Mile 35.5 (Eastbound Mile 0.5) — The Bluebird Tavern, run by Lloyd Gossage, was on the right.

Mile 35.7 (Eastbound Mile 0.3) — On the right (north side) was the original location of the Top o' Th' Ozarks Cafe and Tydol station. Joe Sonderman writes in "Route 66 in the Missouri Ozarks" that brothers Cassie and John Warren opened the restaurant in 1940. Later operators were Mr. and Mrs. Leslie Weldon and Pat Ward. Orin Percy operated the gas station. The café burned in 1950. Raymond Eaton then built a new café on the other side of Conway. On the left (south side), the collapsed wooden building (early 2024) was the DeSuza Liquor Store.

Mile 36.0 (Eastbound Mile 0.0) — Webster County line.

## LIKE A GOOD NEIGHBOR, STATE FARM IS THERE® For all your Auto, Home, Life, Health & Financial Services Needs

#### Providing Insurance & Financial Services

629 West Elm St. Lebanon, MO 65536 (417) 588-1555 carey@careyheitman.com




Carey Heitman, ChFC AGENT



State Farm Life Insurance Company (Not license in MA, NY or WI), State Farm Life and Accident Assurance Company (Licensed in NY and WI) • Bloomington, IL









The Union Bus Depot, also known as the Greyhound Post House and later as the Metro Building, was located at the northeast corner of Route 66 and Highway 5. It was torn down to make room for Walgreens.





The new Munger Moss Motor Court and Gas Station in 1946.





Bill Jones Sr. took over the Shell station operated since the 1920s by his father Harry "Shorty" Jones following Harry's death in 1946. The station, located just east of Lebanon on Route 66, was demolished during construction of I-44.

ROUT



#### LANCE CROMER, INC. USED CARS & TRUCKS



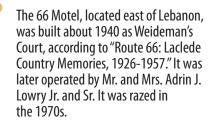
1100 W. ELM | P.O. BOX 561 | LEBANON, MO 65536 Bus: **417-588-2110** | Fax: **417-588-4279** 

#### LANCE Cell 417-664-2168 DUSTY Cell 417-664-2169



The Skyline Cafe was located on Route 66 three miles east of Lebanon.







The Holiday Motel was located in east Lebanon where Tire, Brakes and More is today. Before being bought by B.G. and Marie Williams, it was known as the Travel Town Motel.



Nelson Tavern was a hotel and restaurant built of Spanish design in 1931 at the southwest corner of Route 66 and Highway 5.



2024 LACLEDE COUNTY ROUTE 66 GUIDE & MAP





#### **Your Local Community Newspaper** A Tradition in Laclede County since 1866

You can continue that tradition by becoming better connected with your community with a "traditional" print subscription plus start a new digital tradition.

#### 099 1 Year Subscription

You can receive the print edition delivered to your home or business, plus the e-edition is FREE with your subscription if you prefer to read the newspaper on-line.

WEEKEND

**Q**L



You can call the office at 417-532-9131 with your credit or debit card. RECORD 417-532-9131 • 100 E. Commercial, Lebanon • www.laclederecord.com



Cedar Crest Camp, 12 miles east of Lebanon on Route 66, included cabins, a store and Texaco gas pumps. It was a neighbor to Sunrise View Tourist Court on what today is Hidden Hills Road.

SANDBLASTIN

A17-588-1338

**OVER 50 YEARS IN BUSINESS** 

#### **STOP WASTING** IN VOUR PROJECTS The FASTEST, most EFFICIENT, **MOBILE** option to remove paint and rust.



Zach & Bruce Owen Zach is now the 2nd Generation owner





19947 Route 66 - Lebanon, MO www.owensandblasting.com



2024 LACLEDE COUNTY ROUTE 66 GUIDE & MAP





The shuttered Ed Lentz Truck Stop and Café, on the north side of Interstate 44, just inside Laclede County, burned in 2022. Before I-44 was built, the truck stop was accessible to Route 66 via the old alignment of Missouri 133.



The Harris Tourist Court and Conoco Station were located on the northwest corner of Route 66 and Highway J in Conway, where First State Community Bank is today. The Harris Cafe was on the northeast corner, where the Post Office is today.



Aerial view of the Gasconade River Bridge pre-interstate 44.



The Rock Court Motel and Cafe were located to the west of the Munger Moss on Lebanon's east Route 66.

## MidMo Bank has paid our Kasasa customers MORE THAN \$6 MILLON in Kasasa Rewards since June of 2017.

#### What has your bank paid you?

Member FDIC


# MID-MISSOURI BANK

Open an account in minutes at openaccounts.midmobank.com! Find all of our locations at locations.midmobank.com.

"GET YOUR KICKS ON ROUTE 66

Lebanon • Bolivar • Springfield • Republic • Willard • Mt. Vernon • Stockton • El Dorado Springs • Joplin • Webb City





The Union Bus Depot, also known as the Greyhound Post House, still was a busy place in 1958, the year after New 66/Interstate 44 bypassed old Route 66 in Lebanon. The business was located at the northeast corner of Route 66 and Highway 5. This photo is from a Facebook post by Kerry D. Hilton.


Historic U.S. highway 66, "Route 66" has been designated as an All-American Road and National Scenic Byway in the state of Missouri.



Highway 5-32 cloverleaf in the early years of New Route 66/Interstate 44.



Lee Walker Resort in Hazelgreen.



New Route 66/I-44, on left, bypassed original Route 66 in 1957.







#### We also have a large inventory of used tires and be sure to check out our used car lot!

Mon.-Fri. 8:00am-5:00pm • Sat. 8:00am-4:30pm • Closed Sunday

#### **WWW.SSUPULLIT.COM** Located next to S&S Recycling.



Roll-off, Trailer, and Mobile Crushing Services Available For All Your Metal Recycling Needs

Lebanon, MO 22395 Rt. 66 417-588-3555 Fax 417-588-8955 Mtn. Grove, MO 8930 First Rd 417-926-3360

Fax 417-926-0180

Monday-Friday 8:00am-4:30pm (Closed 12pm-1pm Lunch) Saturday 8:00am-Noon email: contact@ss-recycling.com Buyer of all types of scrap metal.



Dean Elmore in May 1957. The Orchard Hills Package Store was located next to Crow Paint and Glass. Elmore owned the store at this location from 1946 to 1971 until he moved to the current location at 311 E. Elm, where in 2021 it celebrated its 75th anniversary on Route 66.



The shuttered Forest Manor Motel was demolished in 2023. It was across from the Munger Moss Motel on east Route 66 in Lebanon.

MISSOURI ROUTE Route 66 symbolized the renewed spirit of optimism that pervaded the country after economic catastrophe and global war. Often called, "The Main Street of America", it linked a remote and under-populated region with two vital 20th century cities – Chicago and Los Angeles. https://www.national66.org/history-of-route-66/



NORTH STAR CAFE

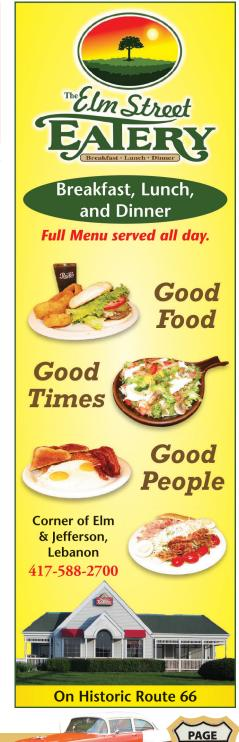
The Lebanon Welcome Sign.

The North Star Café, shown in 1959, was located on the north side of Route 66 in west Lebanon. The building still stands.

# TINTED VISIONS







'Primary' road for Lebanon in 1922

"Citizens in general and road boosters in particular are enthused with the announcement from the office of the State Highway commission that the tentative selection of routes for 1500 miles of the State primary road system included the road passing through Lebanon and Laclede county."

--Laclede County Republican, July 14, 1922

00

ΓΙΟΝΔΙ ΤΥ

ES&RENTAL

Rental at its Best!



### At National TV, shop your way & live your life worry-free!



- Good Credit. No Credit. Bad Credit. No Problem!
- Service Included While You Rent
- No Long Term Obligation
- Many Payment Options Including Online Bill Pay
- 6 Months Same As Cash
- Same Day Delivery
- Quality Name Brand Products
- Shop & Order Online or by Phone

801 S. JEFFERSON, LEBANON • 417-588-2236
 NATIONALTVRENTAL.COM



HISSOUR ROUT



# on Route 66



• Windshield Chip Repair & Replacement • Power Windows • Door Locks • Mirrors

**Conveniently located** 

on Route 66!

417-532-3551• www.crowpaint.com Corner City Rt. 66 and Jackson, Lebanon, MO



#### of Specializing in Hatching and Shipping Chicks.



Chicks • Ducks • Turkeys
Geese • Bantams • Guineas
Game Birds • Peafowl
Rare Breeds

It's our mission to enhance your life by providing you with quality poultry. For showing, for meat, for enjoyment, for eggs, for pets.



#### Clifford & Lena Smith 1936



Clifton & Nancy Smith 2012



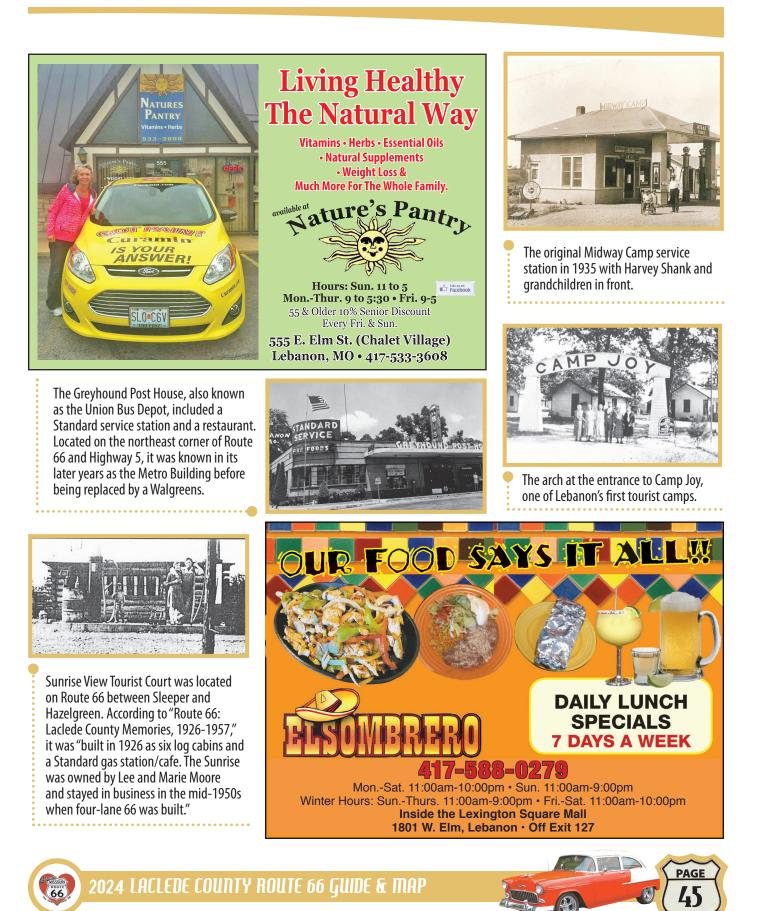



411 W. Commercial St., Lebanon 417-532-4581 www.cacklehatchery.com



Nathaniel Smith 2024 (left) & Jeff Smith 2012 (right)









From 1932 to 1975, the uniquely named Lenz Homotel — an amalgamation of "home" and "motel" -- provided overnight accommodations to Route 66 travelers in Lebanon. In the early days William and Ethel Lenz served home-cooked meals to their guests. The 14-room home was restored and reopened in 2018 by the Palilla and Cochran families as The Manor House Inn.



Route 66, west of Lebanon, looking east. July 1949.

"GET YOUR <u>KICKS ON ROUTE 66</u>"

MISSOU ROUT



Auto Body & Paint • Auto Repairs
 Windshield Repairs • Vehicle Alignments
 DON'T FORGET TO CHECK OUT OUR CARS FOR SALE!



We hope you have enjoyed our guide and map. Now is a great time to plan a scenic trip along Route 66 and reminisce about the





Bunion Derby runners on Route 66 in Arizona on March 17, 1928. Photo courtesy of U.S. Forest Service, Kaibab National Forest. The runners passed through Lebanon on April 23.



# EBANON'S PREMIER DRIVE-THRU COFFEE SHOP

♦ HOT *\number iced coffee* ♦ Macchiatos
♦ ESPRESSO ♦ LATTES ♦ CAPPUCCINOS
♦ FRAPPES ♦ SMOOTHIES ♦ LEMONADES
♦ ITALIAN SODAS ♦ ENERGY DRINKS
♦ KIDS DRINKS ♦ MUFFINS



by the bag

LOS

ucslingers

#### **Drive-Thru Coffee**

Judslingers Drive-Thru Coffee

739 S Jefferson Ave, Lebanon Mon.-Thurs. 6:30am-2:00pm Fri. 6:30am-1:00pm • Sat. 7:30am-1:00pm @MudslingersDriveThruCoffeeLebanonMo

# Trip Down Trip Down Memory Lane



ROUTE

CHICAGO



 Route 66 Memorabilia - gas pumps, cars, postcards, historic photos
 Be sure to visit the Kinderhook Treasures Gift Shop - clothing, ceramics, pins, books and more!

> Rt. 66 Maseam Kinderhook Treasures Gift Shop

Located inside the Lebanon-Laclede County Library 915 S. Jefferson Ave. • 417-532-2148 www.lebanon-laclede.lib.mo.us

MUSEUM